# **Counting pedestrians in the UK**

## Anne Glover Project Director



# **Counting pedestrians in the UK**

- Locations
- Requirements
- Equipment
- Results





# Locations



Strategic Walks Network London



CCESS

**Royal Parks** St James Park London

#### National Trails – Pennine Way



# **Pennine Way National Trail**

"How many people walk the Pennine Way?"







### **Pedestrian counters on National Trails**

### for remote rural sites the equipment needs to be :

- Reliable
- Have good battery life
- Easily disguised not visible
- Waterproof
- Downloadable on site or remotely



### **Pedestrian counters on National Trails**

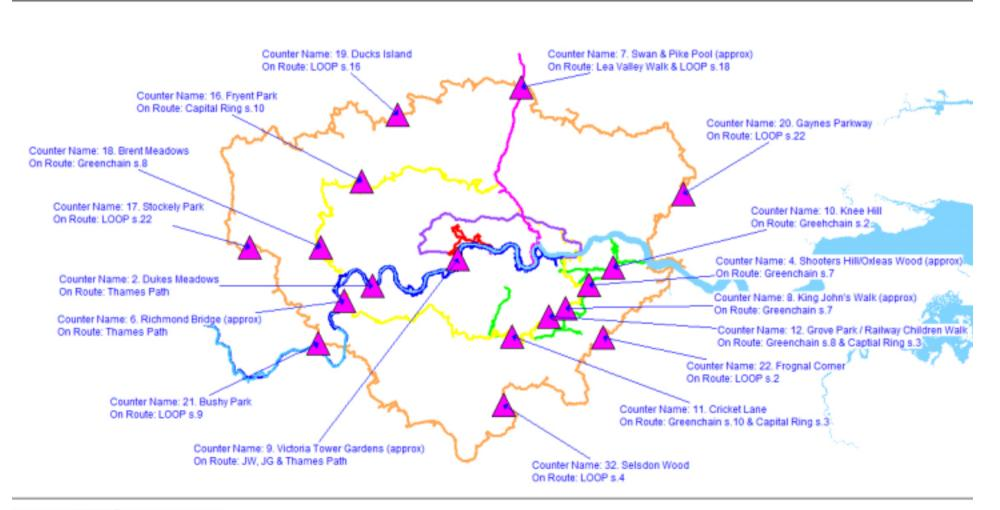


**Evaluation of People Counters with specific recommendations for National Trails in England** 

Report 2006 http://www.nationaltrail.co.uk/downloads.asp?PageId=61



### **Strategic Walks Network London**



CCCESS Company

### **Strategic Walks Network London**



### **Strategic Walks Network London**





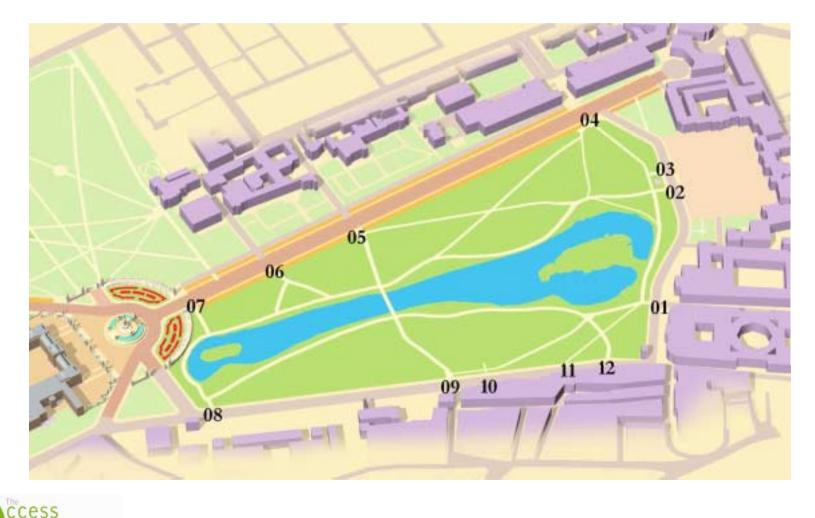


#### For the urban environment :

- Able to be installed invisibly in an urban environment
- Reliable
- Ideally downloadable remotely

### **Royal Parks – St James Park**

How many people use the park ?



# Equipment

### Use Eco Counter equipment

- Long battery life
- Fully waterproof
- Pressure mats good in rural locations
- Passive Infra red sensors better in urban areas with sealed path surfaces
- Data downloaded by telemetry







### **Electronic Counters**



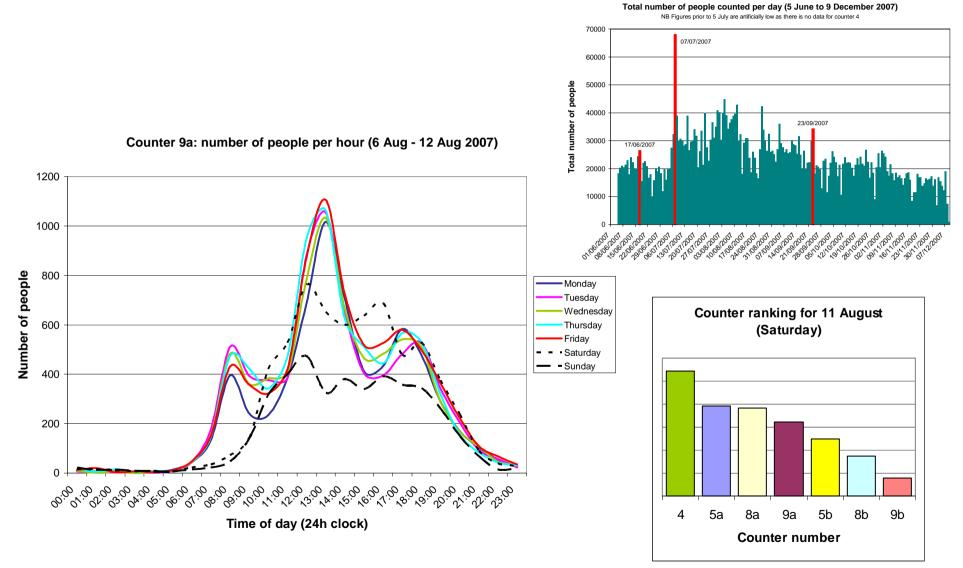




#### www.eco-compteur.com



### **Data - St James Park**



# Data – Strategic Walk Network



*The high green bar is greenchain walking festival. The purple bar is one of the autumn ambles the following weekend* 



### Summary

The needs are basically the same whatever the location

The Eco Counter units are reliable, accurate, and waterproof !

Having immediate access to the data adds value



### Anne.glover@theaccesscompany.com

### phone - 44 7779 582 446 www.theaccesscompany.co.uk

